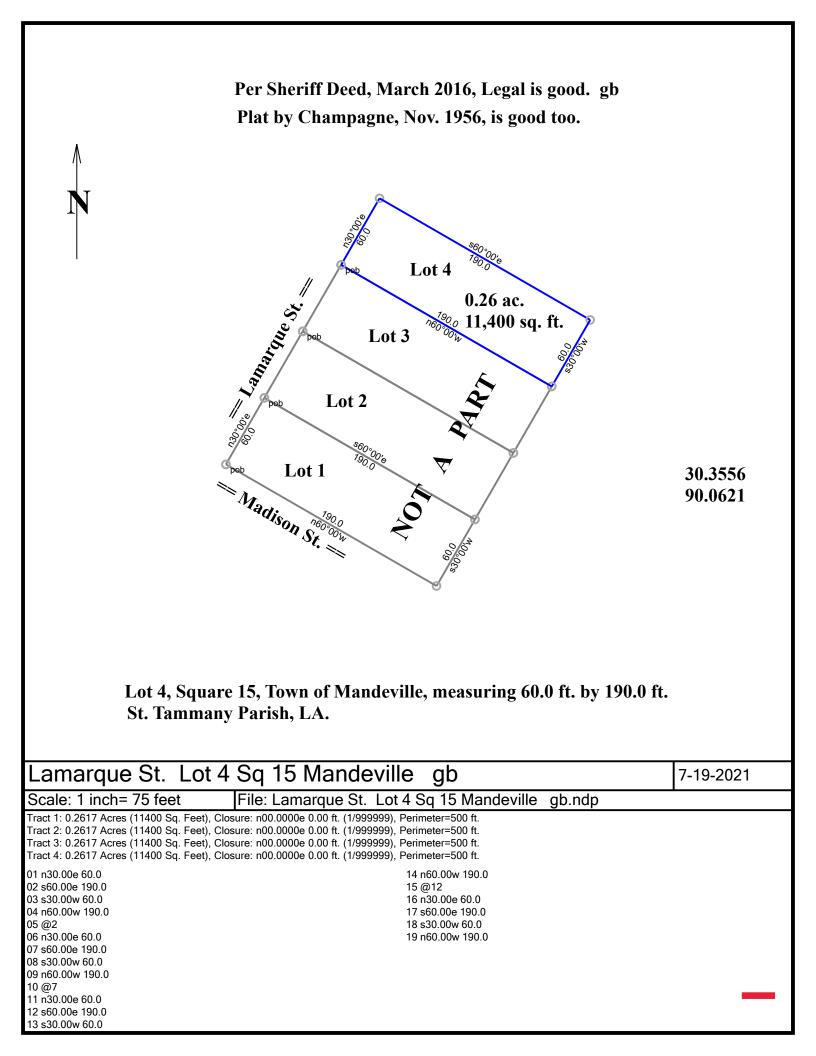


Topo North America™ 9

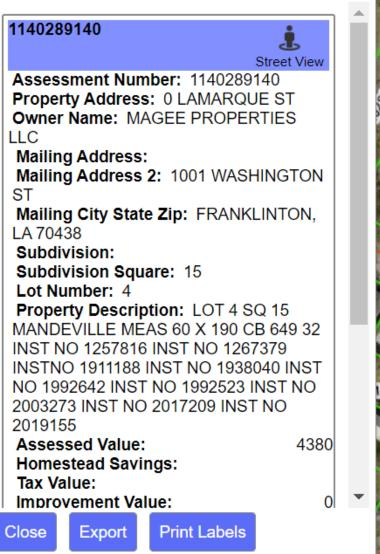


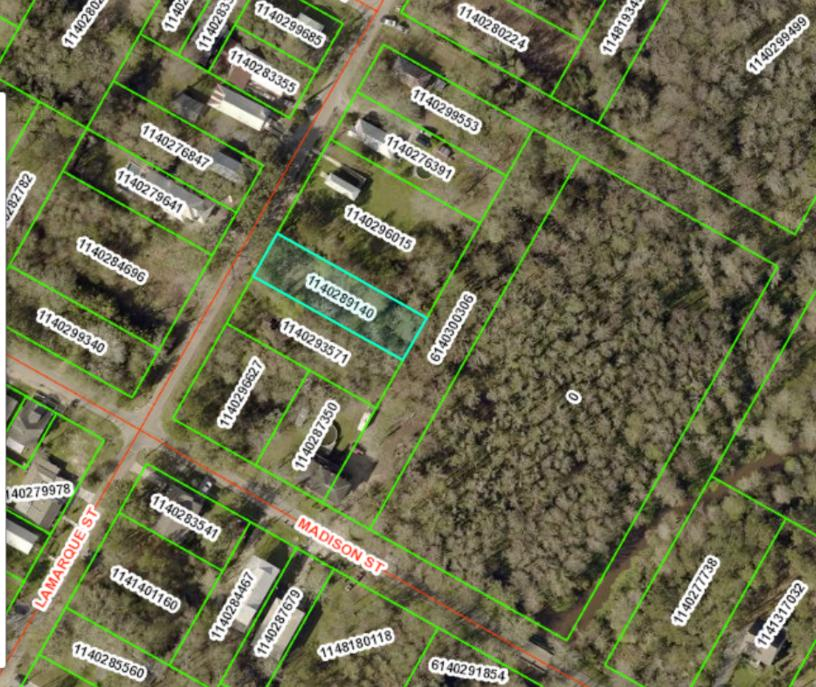






Copyright © 2014 GCT, LLC









Louisiana Flood Map 30.3556 -90.0621



Visible Layers

Preliminary FIRM
Effective FIRM
Bing Hybird

Point Coordinates

Point #	Lat., Long.		
1	30.3556, -90.0621		

Flood information in this table is from the: Preliminary FIRM			not included		
Point	Panel ID	Flood Zone	BFE	Ground Elevation	LOMR
Flood information in this table is from the Effective FIRM					
Point	Panel ID	Flood Zone	BFE	Ground Elevation	LOMR
1	2202020431D 5/16/2012	AE, EL 10	10	6.1	N/A

1. Ground Elevation is provided by USGS's elevation web service which provides the best available data for the specified point. If unable to find elevation at the specified point, the service returns an extremely large, negative value (-1.79769313486231E+308).

Floodplain data that is shown on this map is the same data that your flood plain administrator uses. This web product is not considered an official FEMA Digital Flood Insurance Rate Map (DFIRM). It is provided for information purposes only, and it is not intended for insurance rating purposes. Please contact your local floodplain administrator for more information or to view an official copy of the FIRM or DFIRM.

